CULVER BOULEVARD STORMWATER REGIONAL PROJECT

STORMWATER
INFILTRATION AND RE-USE

OCTOBER 3, 2017



BACKGROUND

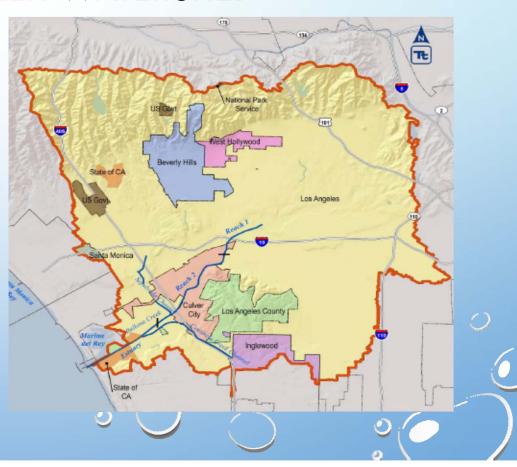
- NOVEMBER, 2012
 - NPDES PERMIT ORDER R4-2012-0175 (MS4 PERMIT) WAS ADOPTED BY THE L.A. REGIONAL WATER QUALITY CONTROL BOARD
 - TOTAL MAXIMUM DAILY LOAD (TMDL) COMPLIANCE
 - COMPLIANCE OPTIONS: MINIMUM CONTROL MEASURES, WATERSHED MANAGEMENT PROGRAM (WMP),
 OR ENHANCED WATERSHED MANAGEMENT PROGRAM (EWMP)
- APRIL, 2016
 - BALLONA CREEK ENHANCED WATERSHED MANAGEMENT PLAN
 - APPROVED BY REGIONAL BOARD

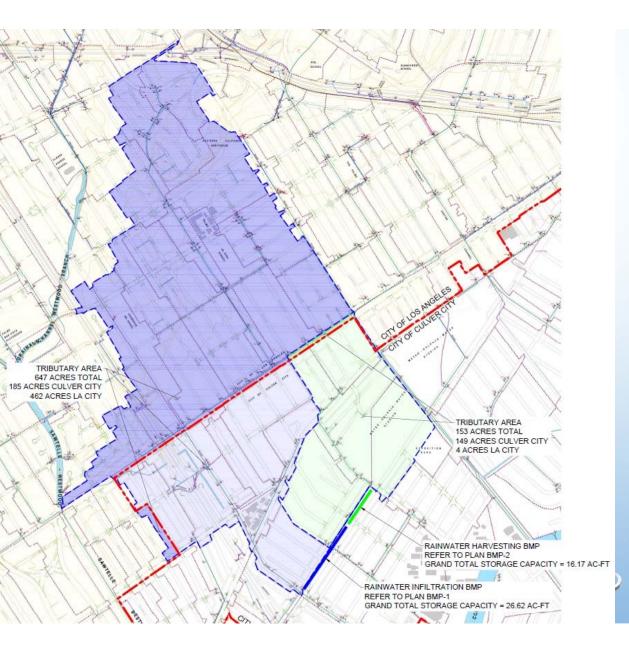


BALLONA CREEK WATERSHED

COMPLIANCE DATE FOR TOTAL MAXIMUM DAILY LOADS:

- METALS & TOXIC
 - 50% BY 2016
 - 100% BY 2021
- BACTERIA
 - 100% BY 2021





PROJECT SCOPE

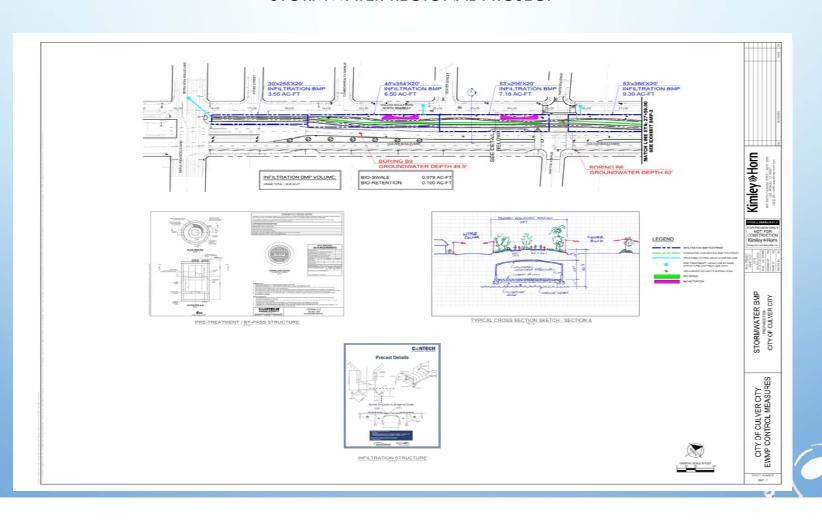
DRAINAGE AREA: 800 acres

- Culver City, 334 acres; 41.75%
- Los Angeles, 466 acres; 58.25%

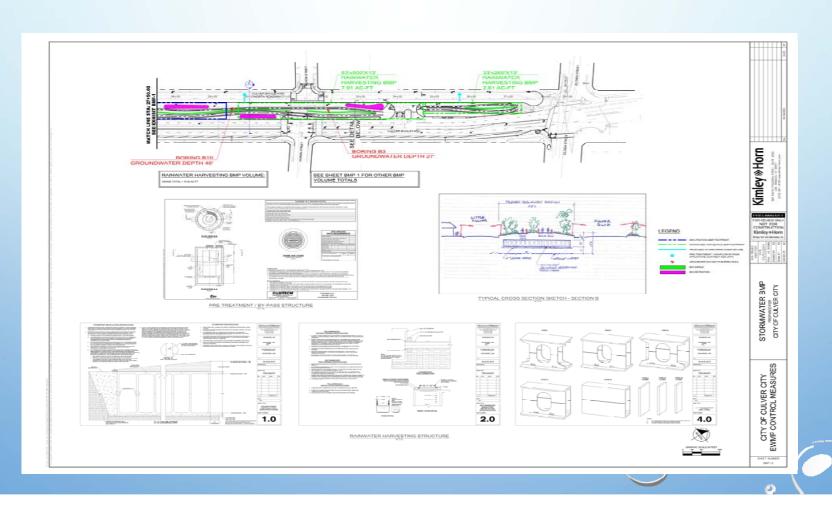
LAND USES

- Single family residential
- Multi-family residential
- Commercial
- Light Industrial
- Public Facilities

CULVER BOULEVARD STORMWATER REGIONAL PROJECT




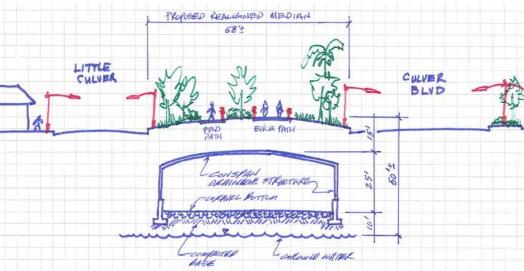
CULVER BOULEVARD STORMWATER REGIONAL PROJECT





HARVEST/RE-USE —





INFILTRATION









PROJECT COST

APPROXIMATELY \$8,000,000

FUNDING SOURCE

- MEASURE CW (CLEAN WATER) PARCEL TAX APPROVED ON NOVEMBER, 2016
- PROPOSITION 84 GRANT



CONTACT

LEE TORRES, P.E., SENIOR CIVIL ENGINEER

LEE.TORRES@CULVERCITY.ORG

(310) 253-6457